





Win-Win Partnership





Finnish Assets

Australian Assets



•••• Outback to consolidate Finnish assets in TSX-Listed vehicle – S2 to own ~40% equity interest

Finnish Success in the Canadian markets – build upon Canadian discovery track record in Finland

Agnico Eagle, Rupert, Kinross, B2Gold, Aurion

100%-owned Paana and the Aarnivalkea discovery = foundational asset; JVs with majors (Kinross and Rupert)

•••• **ERECTION** to consolidate Australian Assets in ASX-Listed vehicle — Outback to maintain exposure via JV interests

Leading Fosterville Land Package contiguous to Fosterville with marquee exploration pedigree



Key Personnel





CRAIG PARRY CHAIRMAN

- Geologist and executive involved in exceptional discoveries including Vizsla Silver's Panuco-Copala silver district, Iso Energy's Hurricane uranium deposit and NexGen's Arrow uranium deposit
- Founder of Inventa Capital, Chairman of Vizsla Silver and a director of Skeena Resources, Vizsla Copper and Surge Copper



CHRIS DONALDSON CEO & DIRECTOR

- Experienced executive with over 25 years focused on capital markets and government/community relations
- Executive chairman of TinOne Resources and former Director of Corporate Development with Western Copper & Gold



DR. CHRISTOPHER LESLIE SENIOR ADVISOR

- Economic geologist with over 15 years of experience in mineral exploration primarily focused on discovery and advancement of gold deposits
- Integral member of the discovery team at the 11.7 Moz Blackwater Gold deposit in central BC
- Ph.D. in economic from CODES, University of Tasmania, M.Sc. In geological Sciences from UBC, Registered as Professional Geoscientist with EGBC



OTA HALLY CFO & DIRECTOR

- Chartered Professional Accountant and Chartered Financial Analyst with broad experience in executive level financial management positions across multiple industries
- Formerly with Yamana Gold, Endeavour Mining and Pan American Silver







GEORGE SALAMIS STRATEGIC ADVISOR TO OUTBACK

- Geologist with a wealth of technical and strategic expertise in the Central Lapland district; worked as Vice President of Riddarhyttan Resources AB and advancing what is now known as the Kittilä Mine until its sale to Agnico Eagle
- Over 30 years of experience in mining and resource exploration industry and has been involved in over \$2 billion of M&A transactions
- Currently the Executive Chairman of Integra Resources and was Executive Chairman of Integra Gold Corp. which was sold to Eldorado Gold Corporation for C\$590 million in 2017





MARK BENNETT EXECUTIVE CHAIRMAN

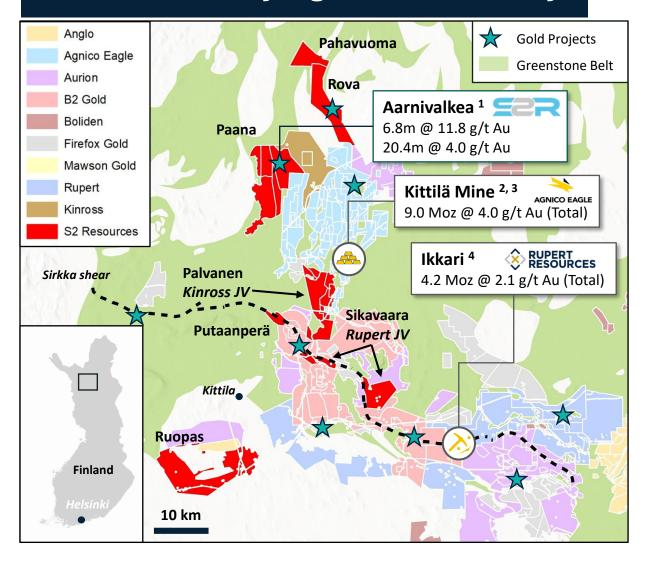
- Ph.D. geologist with 26 years' experience in gold, nickel and base metal exploration and mining
- Two times winner of the Association of Mining and Exploration Companies "Prospector Award" for discoveries including the Thunderbox Gold Mine, the Waterloo nickel mine and the world class Nova-Bollinger nickel-copper mine
- Led Sirius from prior to discovery of Nova, through feasibility, financing, permitting and construction



ROHAN WORLAND CHIEF GEOLOGIST

- Geologist with 30 years of global experience with a particular focus on generative exploration on high-grade epithermal gold and extensive experience exploring for orogenic gold, intrusion related gold, iron-oxide copper gold and volcanogenic massive sulphide polymetallic deposits
- Previously worked for Newmont and Normandy Mining

Finland: Globally Significant Area Play





^{2.} Agnico Eagle website (agnicoeagle.com), Dec. 31, 2023 Reserve & Resource statement



The Foundation

Kittilä Mine

• 3.6 Moz at 4.1 g/t Au (P&P), 2.8 Moz at 3.5 g/t Au (M&I+I)²



2.7 Moz at 4.5g/t Au produced between 2009-2023³

AGNICO EAGLE

The Next Generation

Ikkari Discovery

- Mar 2020 discovery
- 4.2 Moz at 2.1 g/t Au (M&I+I)4

• 111,896 km drilling

Prolific Recent Exploration Results (g-m intercepts*) RUPERT RESOURCES Aurion ONLY 111,896m 72,683m 15,775m 13,000m

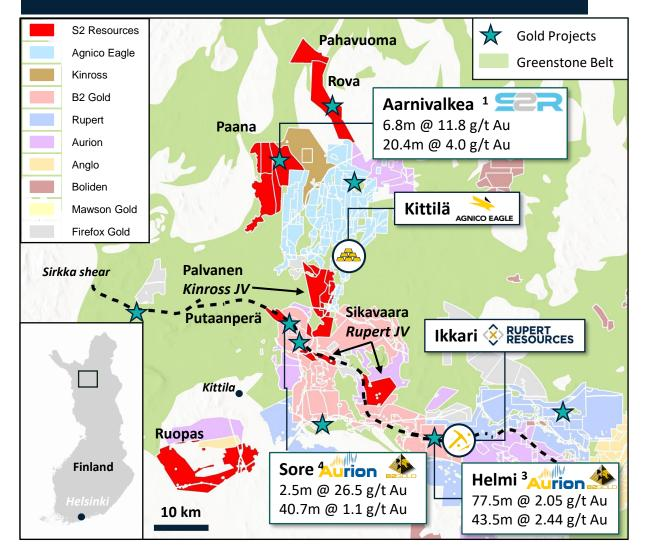
Showing non-infill intercepts in 2023-2024 and total project drilling metreage, S2 holes drilled pre-2022!



^{3.} Agnico Eagle website (agnicoeagle.com), 2009-2023 annual results reports

^{4.} Rupert Resources website (rupertresources.com), Oct. 24th, 2023 NI 43-101 Technical Report

Outback: Next Generation Discovery





^{2.} Firefox Gold website (firefoxgold.com), July 18th, 2023 NR and Sept. 9th, 2021 NR (sedar.com)





- +1.3km long gold zone tested <400m vertically, wide open for expansion
- Only 13,000 m drilled at Aarnivalkea with \$5 million spent since 2020 discovery exploration advancement stopped by Covid-19 (S2 pivoted to Australia)
- Analogous geological setting to and ~16km north of Agnico's 9.0 Moz Kittilä Mine
- 3,000 m (8-10 hole) program targeting high-grade mineralization planned 2H24









• **Rupert JV** – Rupert spending ~C\$5M in exploration over 6 years for a 70% interest

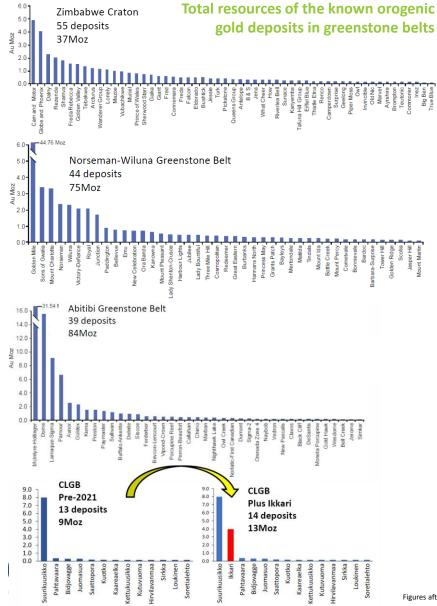
- BLUE SKY UPSIDE One of the Largest junior land package in the CLGB
 - Underexplored 35,456 hectares with HIGH discovery potential
 - Rova strong Au-As-Sb geochemical anomaly lacking drill testing
 - Putaanperä strong Au-As-Sb geochemical anomaly along the Sirkka shear



^{3.} Aurion Gold website (aurion.com), May 2nd, 2022 NR and June 13th, 2022 NR

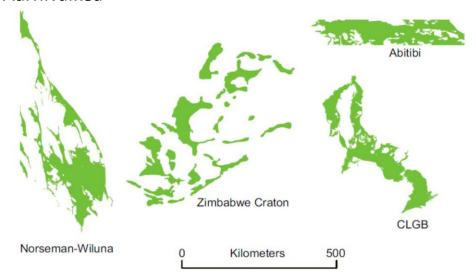
^{4.} Aurion Gold website (aurion.com), March 19th, 2024 NR

Finland CLGB Gold Potential





- •••• Significant greenstone gold districts show a pattern of deposit size distribution
- •••• The CLGB (Central Lapland Greenstone Belt) distribution is skewed lacking 1 to 5 Moz deposits, due to:
 - Immature exploration first gold discovery in 1984
 - State system
 - Limited outcrop due to widespread cover
- •••• Increased exploration is leading to new discoveries in the CLGB:
 - Rupert Resources 4Moz Ikkari
 - B2/Aurion Kutuvuoma-Ikkari
 - S2 Aarnivalkea



Proposed Transaction



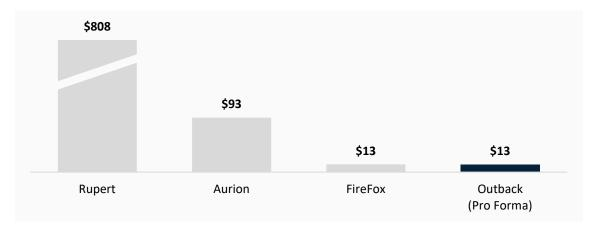
Proposed Transaction		ck Goldfields Corp. to acquire 100% S2's portfolio of projects located in the Central Lapland Greenstone Belt in Finland I receive an option to earn-into Outback's projects located in the Greater Fosterville area of Victoria, Australia
Cash + Share Consideration		l receive consideration of C\$7 million for the Finnish Portfolio C\$1.5 million cash and C\$5.5 million in common shares of Outback
Concurrent Financing		ck to raise a minimum of C\$5m in equity financing by way of private placement letion of the Proposed Transaction is subject to completion of the Financing
Financing Terms	\$5,000 • Subsc	rick to issue a minimum of 125,000,000 subscription receipts at a price of \$0.04/receipt for minimum gross proceeds of 0,000 ription receipts will convert into one Unit - each Unit is one common share and one common share purchase warrant (3-erm at \$0.06)
	• Plann	ed share consolidation of outstanding common shares pursuant to which it will issue one post consolidation share for each re-consolidation shares (12,5000,000 units @ \$0.40/unit with \$0.60 warrant)
Ownership	• On co	mpletion of the Proposed Transaction, S2 will own ~35-45% of the issued and outstanding common shares of Outback
Proposed Timing	• Antici	pated to occur approximately 60 days from the date of execution of the Definitive Agreement (second quarter of 2024)



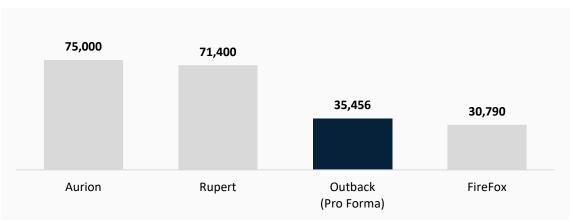
Outback Positioned for Value Creation



Market Capitalization (C\$m)¹



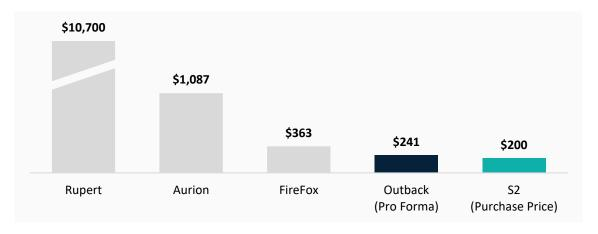
CLGB Land Holdings (ha)



Outback Capital Structure (Pro Forma)¹

Shares Outstanding	32.1 million
Market Capitalization (C\$0.40)	C\$12.8 million
Options Outstanding (C\$1.10 – C\$3.00)	58,500
Warrants Outstanding (C\$0.60)	12,500,000
Fully Diluted	44.6 million
Cash on Hand	~C\$3.2 million
Pro Forma Ownership	S2 (43%) / New Equity (39%) / Existing (18%)

Valuation (EV/hectare)¹

















High-Grade Gold

4.0m @ 18.14 g/t Au¹ (FAVD62) hosted in sheared and deformed quartz-carbonate veins with strong As-Ag-Bi-Sb-W geochemical association.

Abundant Free Gold

Preliminary petrography highlights abundant free-gold grains associated with pyrite, pyrrhotite and/or arsenopyrite.

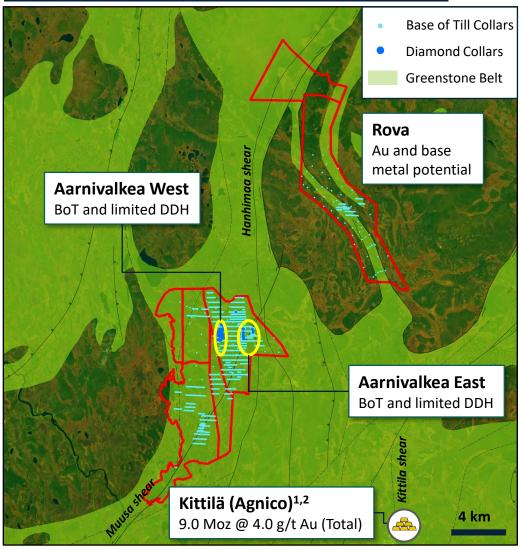






Paana & Northern Licences



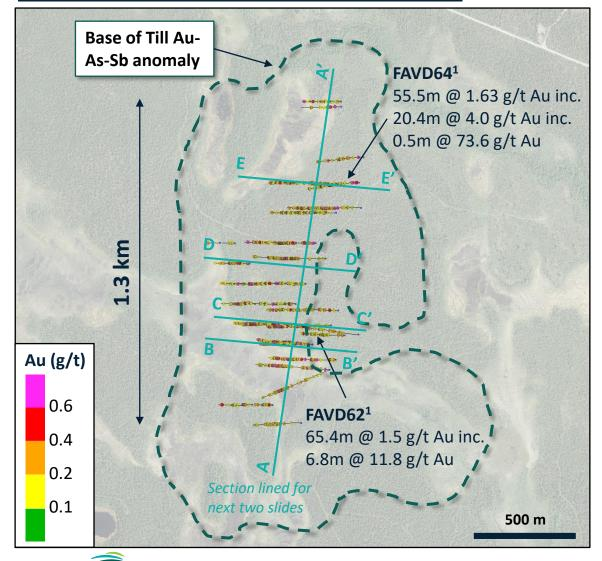


- •••• Prospective Structural Setting: Project covers extensions of regional shear zones considered highly prospective for orogenic gold mineralization with many geological similarities to the 9.0 Moz Kittilä deposit^{1,2} (24 km southeast).
- **Discovery:** Aarnivalkea West discovery through a systematic approach of shallow drilling across surface geochemical anomaly, however, hole FAVD62 (6.8m @ 11.8 g/t Au¹) demonstrated depth potential and scale.
- •••• Exploration framework in place: S2 spent over \$12.5 million on systematic exploration across its Finnish project portfolio, over half spent on the Paana group of tenements.
- •••• Target Rich: Northern tenement package includes Aarnivalkea East discovery as well as the high-prospective Rova target.
- •••• Work paused during peak discovery momentum: Follow-up drilling was halted at the onset of the COVID pandemic. Subsequent, potentially high-impact programs were reduced.



Agnico Eagle website (agnicoeagle.com), Dec. 31, 2023 Reserve & Resource statemen Agnico Eagle website (agnicoeagle.com), 2009-2023 annual results reports





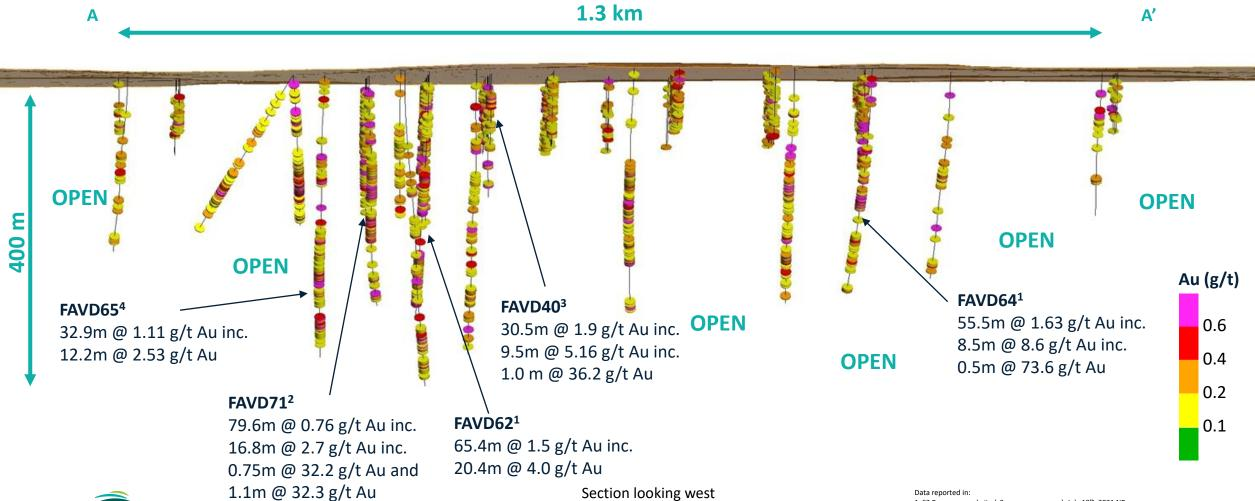
- followed by base of till drilling led to the definition of a 1.3 km north-trending corridor of deformed and altered greenstones with associated broad zones of gold mineralization
- Sparce drilling: Only 13,000 m of core drilling in 88 holes where only 12 holes (4,700m) were drilled deeper than 300 m. Significant potential of high-grade zones exist at depth.
- •••• Diamond drilling to date: Has defined a significant shear zone with intense hydrothermal alteration with local high-grade gold mineralization:
 - 65.4m @ 1.5 g/t Au including 6.8m @ 11.8 g/t Au (FAVD62)¹
 - 55.5m @ 1.6 g/t Au including 20.4m @ 4.0 g/t Au (FAVD64)¹
 - 79.6m @ 0.76 g/t Au including 16.8m @ 2.7 g/t Au (FAVD71)²
 - 30.5m @ 1.9 g/t Au including 9.5m @ 5.2 g/t Au (FAVD40)³
- •••• Mineralization remains open: Downdip and along strike
- •••• Aarnivalkea West has the potential to be a significant greenstone-hosted orogenic gold system



- 1. S2 Resources website (s2resources.com.au), July 19th, 2021 NR
- 2. S2 Resources website (s2resources.com.au) Oct. 11th, 2021 NR
- 3. S2 Resources website (s2resources.com.au) Sept. 26th, 2019 NR

North-south section through Aarnivalkea West showing widely spaced deeper drill holes with select assay highlights. Future drill programs will target high-grade controls and strike extensions.

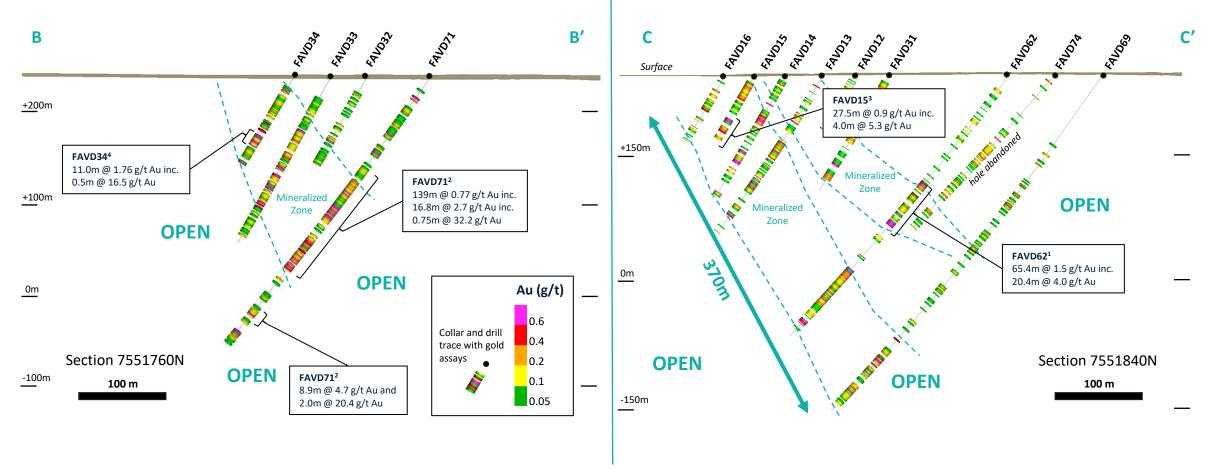




- 1. S2 Resources website (s2resources.com.au), July 19th, 2021 NR
- 2. S2 Resources website (s2resources.com.au) Oct. 11th, 2021 NR
- 3. S2 Resources website (s2resources.com.au) Sept. 26th, 2019 NR
- 4. S2 Resources website (s2resources.com.au) Aug. 9th, 2021 NR

East-west sections spaced through Aarnivalkea West demonstrate scale-potential, areas that remain open, and the presence of parallel, east-dipping mineralized shear zones. Future drill programs will target high-grade controls and dip extensions.



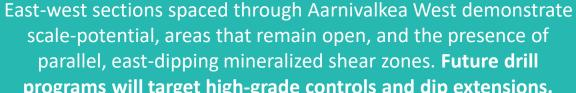


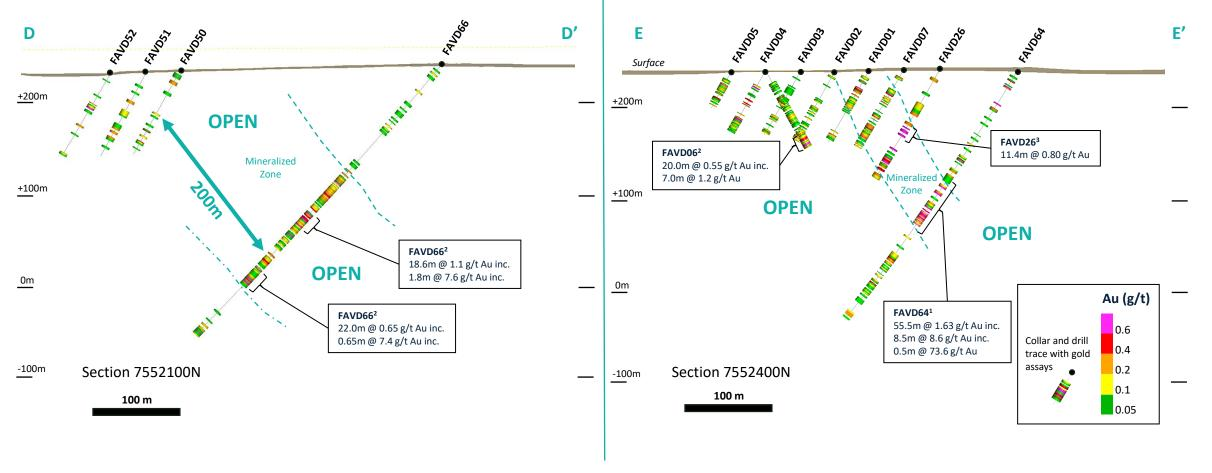


Data reported in:

- 1. S2 Resources website (s2resources.com.au), July 19th, 2021 NR
- 2. S2 Resources website (s2resources.com.au) Oct. 11th, 2021 NR
- 3. S2 Resources website (s2resources.com.au) Aug. 5th, 2019 NR
- 4. S2 Resources website (s2resources.com.au) Oct. 8th, 2019 NR

scale-potential, areas that remain open, and the presence of parallel, east-dipping mineralized shear zones. Future drill programs will target high-grade controls and dip extensions.



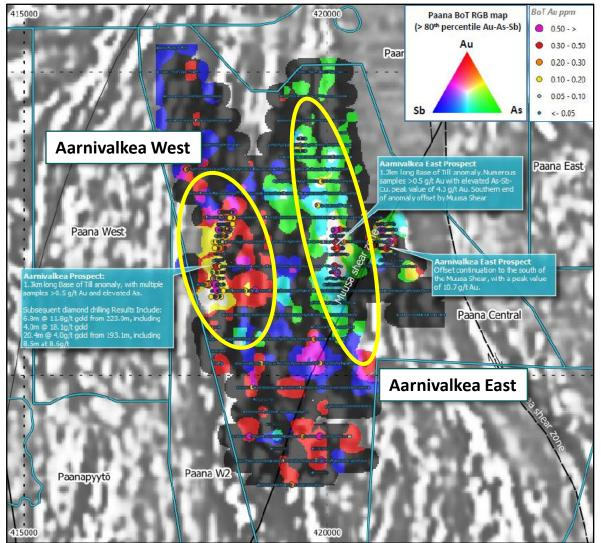




Sections looking north

- 1. S2 Resources website (s2resources.com.au), July 19th, 2021 NR
- 2. S2 Resources website (s2resources.com.au) Aug. 5th, 2019 NR
- 3. S2 Resources website (s2resources.com.au) Oct. 8th, 2019 NR
- 4. S2 Resources website (s2resources.com.au) Aug. 9th, 2021 NR






- •••• Target Generation: Base of till drilling defined numerous anomalous trends and discrete anomalies that have been followed-up with some diamond drilling.
- •••• Aarnivalkea East: 1.2 km long base of till anomaly with numerous samples >0.5 g/t Au (peak 10.7 g/t Au) with elevated As-Sb-Cu. Only tested by 13 shallow drill holes so far with anomalous results (3.7 at 0.9 g/t Au¹), further deeper diamond drilling warranted
- •••• Base of Till Drilling: Variable till coverage so many holes didn't reach bedrock - further ToB work is required.

Aarnivalkea West

Aarnivalkea East





Paana Project | Next Steps



Phase 1 Exploration

Geoscience (~\$50k)

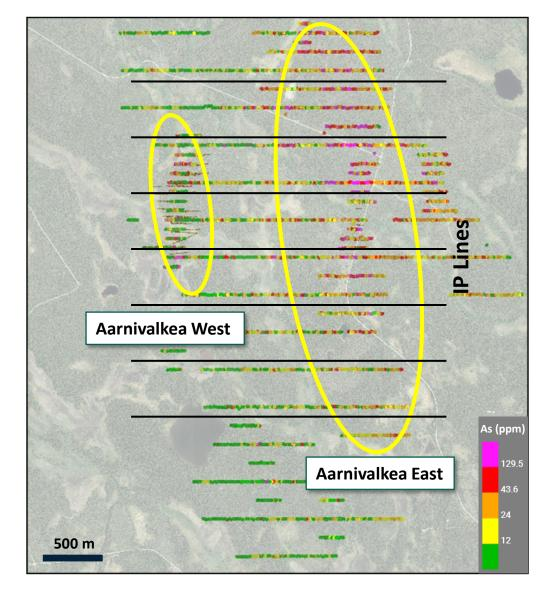
- Drill core relog to build a stronger geological understanding to inform the next phase of drilling and subsequent modelling.
- Further targeting across the Paana project integrating new airborne geophysics to refine areas for new and infill TOB drilling (Phase 2).

Geophysics (~\$250k)

- IP geophysics to investigate the scale of the broad pyrite alteration footprint surrounding Aarnivalkea West and extended survey grid to Aarnivalkea East (20-line km). High resolution drone MAG on Paana, Rova and Putaanperä to better define structural trends.

Drilling (~\$2.0m)

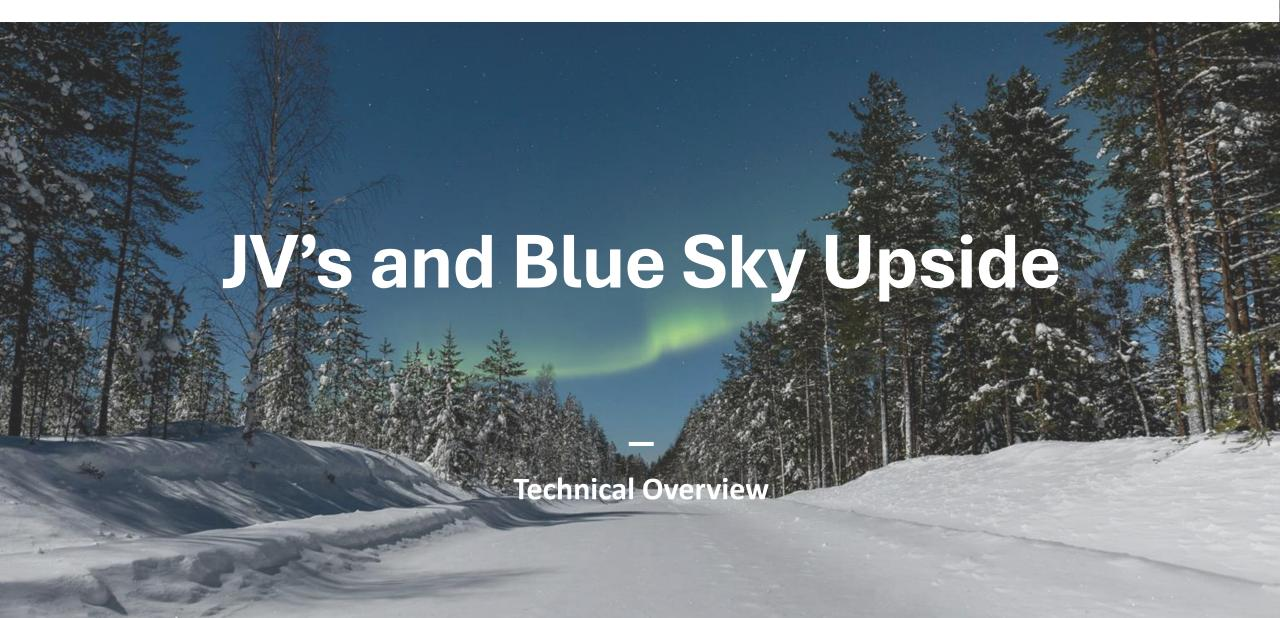
- Targeting high-grade controls and extensions (down-dip and along-strike) at **Aarnivalkea West** (6 to 8 holes for 3,000 to 3,500 m)
- Shallow drilling targeting near-surface mineralization at the broad 3.6 km long **Aarnivalkea East** geochemical anomaly (10 to 15 holes for 1,000 to 1,500 m)





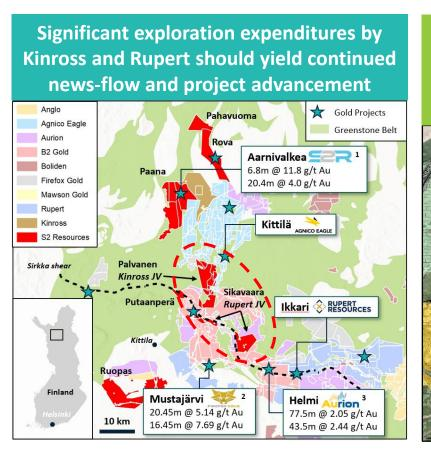






Earn In Projects





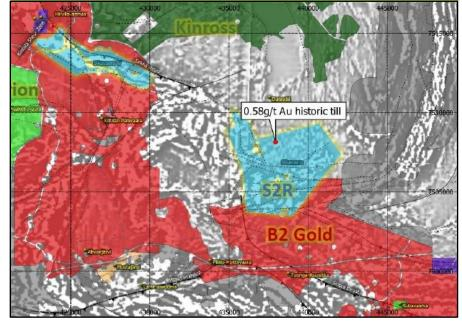
Kinross JV - Approximately \$9 (CAD)
Million JV exploration spend over 4
years for 70% interest



Rupert JV - Approximately \$5 (CAD)

Million JV exploration spend over 6

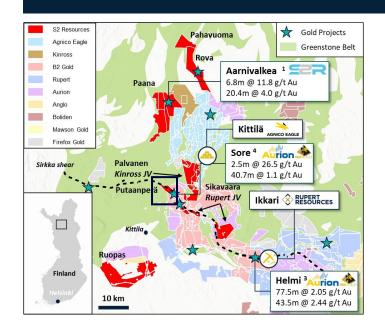
years for 70% interest





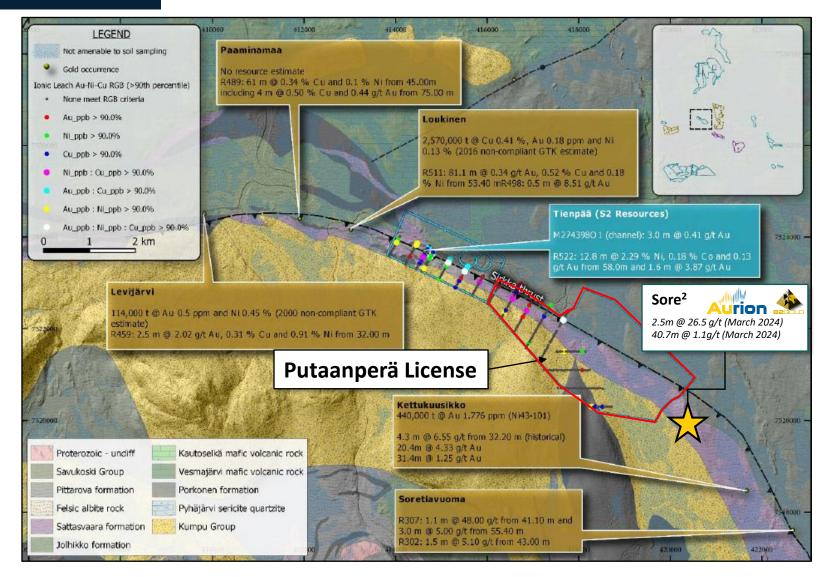
Putaanperä Project





Situated along 7.3km of the Sirkka shear that also hosts the Ikkari discovery 45km to the SE along strike equivalent units as well as <1km from Aurion/B2 Gold's new Sore greenfield discovery

Ionic leach sampling defined 3.6km trend of anomalous Au-As-Ag-Cu¹





^{1.} S2 Resources website (s2resources.com.au) Oct. 24th, 2018 NR

^{2.} Aurion Resources website (aurionresources.com) March 19th, 2024 NR







Key Success Factors



Emerging Tier 1 Jurisdiction

Finland is a top ranked jurisdiction host to very prospective yet underexplored geology, has a clear regulatory framework and has seen inflow of majors

Outback Teed Up for Resource Delineation at Aarnivalkea

Key exploration project with +1.3km gold zone with high potential, all holes drilled to <400m depth = walk-up drill targets



Canadian Junior Mining Companies Leading the Exploration Frontier

Aurion and Rupert boast a combined ~C\$800mm market capitalization

Tier 1 Discovery Potential

Major greenstone belts (Abitibi, Norseman, Zimbabwe) host +200 moz Au and +300 years of continual exploration combined versus CLGB at < 15 moz Au and < 15 years of exploration

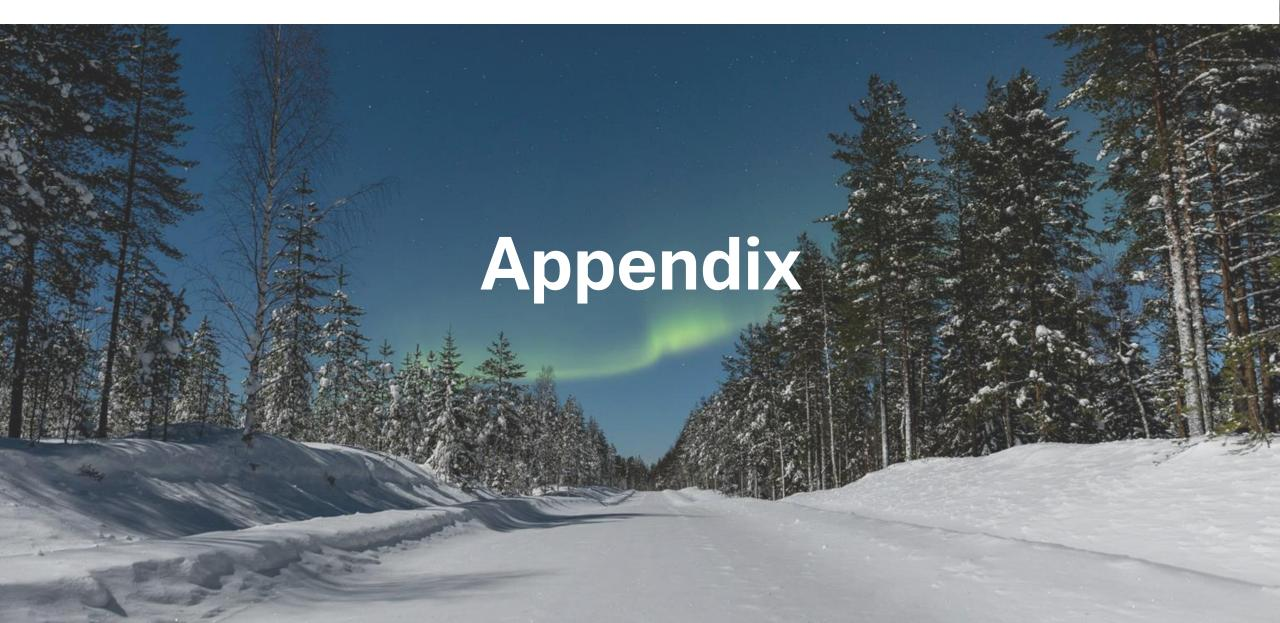
Canadian Major and Senior Mining Company Presence

Agnico Eagle, Kinross and B2Gold actively exploring



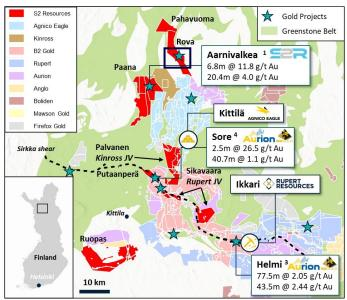






Rova Project

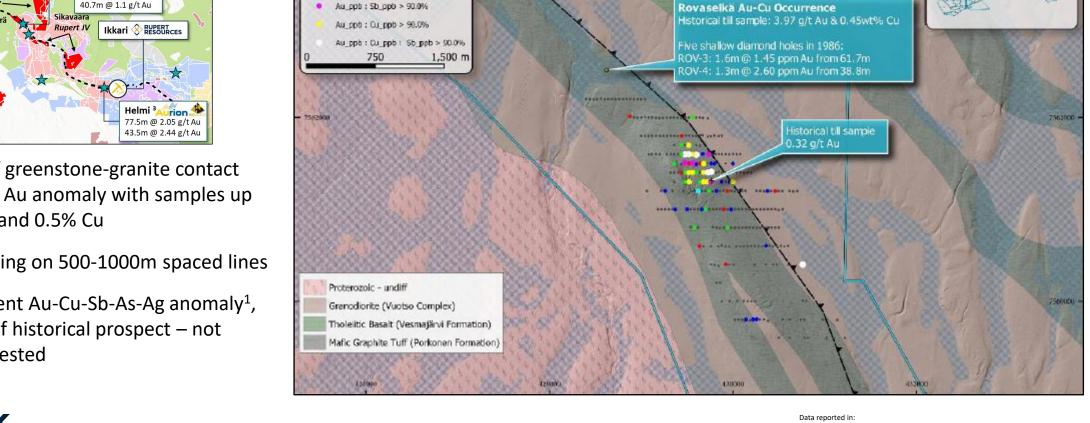




17 km trend of greenstone-granite contact with 4 by 3 km Au anomaly with samples up to 3.97 g/t Au and 0.5% Cu

Base of till drilling on 500-1000m spaced lines

Strong coincident Au-Cu-Sb-As-Ag anomaly¹, 1.3 km south of historical prospect – not diamond drill tested



438000

Historical till sample

LEGEND Not amenable to soil sampling

ionic Leach Au-Cu-Sb RGB (>90th percentile)

None meet RGB criteria.

Ou ppb : 5b ppb > 90.0%

Au_ppb > 90.0%

Ou_ppb > 90.0%

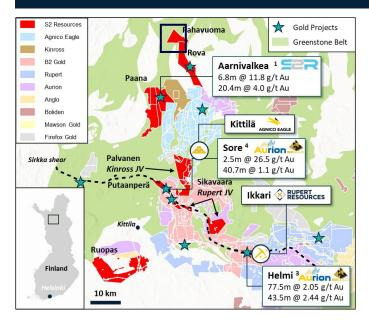
Sb_ppb > 90.0%

430000



Pahasvuoma Project



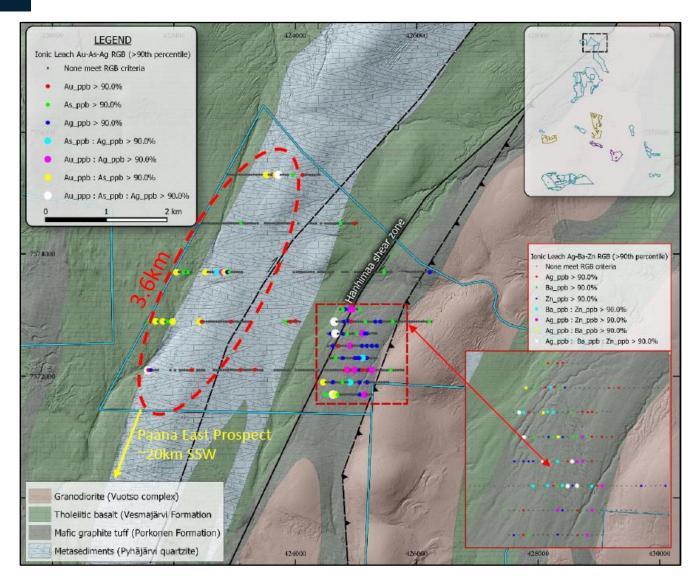


Approximately 5km north and along strike from Aarnivalkea situated on the same mafic-sediment contact with no documented historic exploration

S2 defined a 3.6 km trend of anomalous Au-As-Ag¹ in 800m spaced ionic leach sampling.

S2 defined a strong Zn-Au-Ag-Ba¹ anomaly spatially associated with similar stratigraphy of Kittilä (mafic tuffs)





Board, Management & Advisors



CRAIG PARRY CHAIRMAN

Geologist, an experienced executive, and a member of the Australasian Institute of Mining and Metallurgy (AusIMM). Over fifteen years of mineral exploration experience in gold, petroleum, diamonds, iron ore, copper, coal and uranium. Mr. Parry holds an Honours Degree in Applied Geology from the University of New South Wales. Mr. Parry is also the Chairman Vizsla Silver, Vizsla Copper and Goldbull Resources and is a director of Skeena Resources.



OTA HALLY CFO & DIRECTOR

Chartered Professional Accountant and a Chartered Financial Analyst with broad experience in executive level financial management positions across multiple industries. Formerly with Yamana Gold, Endeavour Mining and Pan American Silver.



LOUIS ARCHAMBEAULT DIRECTOR

Engineer by profession, B.Eng in Mining and Mineral Engineering and an M.Eng in Mineral Economics and Artificial Intelligence, both from McGill University. Currently VP Corporate Development at Orezone and formerly with Goldcorp and CIBC.



ERIC ZAUNSCHERB DIRECTOR

Eric Zaunscherb is a Canadian geologist with over thirty years of experience as a mining analyst. He has enjoyed working in Toronto, Vancouver, and London, learning best practices in capital markets and seeing hundreds of exploration, development and mining projects globally.



CHRIS DONALDSON CEO & DIRECTOR

Experienced executive with 25 years focus on capital markets, government and community relationships. Executive Chairman of TinOne Resources and CEO of Vizsla Copper Corp. Formerly director of Corporate Development with Western Copper and Gold (TSX and NYSE American listed company).



DR. CHRISTOPHER LESLIE SENIOR TECHNICAL ADVISOR

Christopher Leslie, Ph.D., P.Geo., is an economic geologist with over 15 years of experience in mineral exploration primarily focused on the discovery and advancement of gold deposits. In 2009, he was an integral member of the discovery team at the Blackwater Gold project in central BC where he supervised the exploration and initial resource delineation drill programs that lead to the most recent mineral reserve estimate of 11.7 Moz Au. Mr. Leslie has a Ph.D. in economic geology from CODES, University of Tasmania, an M.Sc. in geological sciences from the University of British Columbia and a B.Sc. in geological sciences from the University of Alberta. Mr. Leslie is a registered Professional Geoscientist with EGBC.



GEORGE SALAMIS STRATEGIC ADVISOR TO OUTBACK

George Salamis is a geologist with over 30 years of experience in the mining and resource exploration industry and has been involved in over \$2 billion of M&A transactions over the course of his career. Mr. Salamis is currently the Executive Chairman of Integra Resources and was Executive Chairman of Integra Gold Corp. which was sold to Eldorado Gold Corporation for C\$590 million in 2017. Mr. Salamis co-led the efforts behind the 2016 Integra Gold Rush Challenge and the 2017 #DisruptMining initiatives that encouraged innovation and technology disruption in the mining industry and went on to co-found VRIFY Technologies, a company specializing in creating immersive digital experiences and Artificial Intelligence driven mining exploration targeting solutions.



LIZ MONGER MARKETING & IR

Liz has over 25 years of investor relations, communications and compliance experience in the mining space. Liz has a proven track record of bringing innovative ideas to the table and building strong relationships within the investment community to strategically position companies with institutional and retail investors, analysts, newsletter writers and stakeholders.

Disclaimer



No stock exchange, securities commission or other regulatory authority has approved or disapproved the information contained on this presentation. This presentation is not an offer to purchase securities and does not constitute an offering document under Securities legislation. All information is presented in Canadian dollars unless otherwise stated; as of the date indicated on the front of this presentation. This presentation contains information obtained by the Company from third parties. The Company believes such information to be accurate but has not independently verified such information.

This presentation contains "forward-looking information" concerning the future financial or operating performance of Outback Goldfields Corp. ("Outback" or the "Company") and other statements that express management's expectations or estimates of future developments, circumstances or results. Generally, forward-looking information can be identified by the use of forward-looking terminology such as "seeks", "believes", "anticipates", "plans", "continues", "budget", "scheduled", "estimates", "expects", "forecasts", "intends", "projects", "projects", "proposes", "potential", "targets" and variations of such words and phrases, or by statements that certain actions, events or results "may", "will", "could", "would" or "might" "be taken", "occur" or "be achieved". Forward-looking statements included in this presentation include statements regarding potential mineralization and mineral resources, near-term catalysts, and future plans, strategies and objectives of Outback. While all forward-looking statements involve various risks and uncertainties, these statements are based on certain assumptions that management of Outback believes are reasonable, including that it will be able to obtain financing and on reasonable terms, that its current exploration and other objectives can be achieved, that its exploration and other activities will proceed as expected, that widespread epidemics or pandemic outbreak including the COVID-19 pandemic will have no or minimal impact to Outback's business, that its community and environmental impact procedures will work as anticipated, that general business and economic conditions will not change in a material adverse manner, that Outback will not experience any material accident, labour dispute or failure or shortage of equipment, and that all necessary government approvals for its planned exploration and potential development activities will be obtained in a timely manner and on acceptable terms. There can be no assurance that the forward-looking statements will prove to be accurate and actual results and future events could differ materially from those anticipated in such statements. Important factors that could cause actual results to differ materially from the Outback's expectations include, among others, the actual results of current exploration activities being different than those anticipated by Outback, changes in project parameters as plans continue to be refined, changes in estimated mineral resources, future prices of metals, increased costs of labor, equipment or materials, availability of equipment, failure of equipment to operate as anticipated, accidents, effects of weather and other natural phenomena, risks related to community relations and activities of stakeholders, and delays in obtaining governmental approvals or financing. Although Outback has attempted to identify important factors that could cause actual results to differ materially, there may be other factors that cause results not to be as anticipated, estimated or intended. There can be no assurance that such statements will prove to be accurate as actual results and future events could differ materially from those anticipated in such statements. Accordingly, readers should not place undue reliance on forward-looking statements. Outback does not intend, and expressly disclaims any intention or obligation to, update or revise any forward-looking information or statements whether as a result of new information, future events or otherwise, except as required by law.

Data disclosed in this presentation relating to sampling and drilling results is historical in nature. Neither the Company nor a qualified person has yet verified this data and therefore investors should not place undue reliance on such data. In some cases the data may be unverifiable due to lack of drill core or open-workings. The Company's future exploration work will include verification of the data. The potential quantity and grade of any exploration target in this presentation is conceptual in nature, there has been insufficient exploration to define a mineral resource and it is uncertain if further exploration will result in the exploration target being delineated as a mineral resource. Mineralization hosted on adjacent and/or nearby and/or geologically similar properties is not necessarily indicative of mineralization hosted on the Company's property. The technical information disclosed presentation has been reviewed and approved by Dr. Christopher Leslie, P. Geo., a qualified person as defined by National Instrument 43-101.





